



Review Plants on Rich-Magnesium Dolomite Barrens: A Global Phenomenon

Juan Mota ¹^[10], Encarna Merlo ¹, Fabián Martínez-Hernández ¹^[10], Antonio J. Mendoza-Fernández ^{1,2}^[1], Francisco Javier Pérez-García ¹ and Esteban Salmerón-Sánchez ^{1,*}^[1]

- ¹ Departamento de Biología y Geología, CEI·MAR and CECOUAL, Universidad de Almería, 04120 Almería, Spain; jmota@ual.es (J.M.); emerlo@ual.es (E.M.); fmh177@ual.es (F.M.-H.); amf788@ual.es (A.J.M.-F.); fpgarcia@ual.es (F.J.P.-G.)
- ² Departamento de Botánica, Unidad de Conservación Vegetal, Universidad de Granada, 18071 Granada, Spain
- * Correspondence: esanchez@ual.es

Simple Summary: Little is known about the relationship between dolomite soils and the flora that develops on them due, among other reasons, to their diffuse separation from limestone, and the lack of a common approach and terminology. Thus, the main aim of the present review was to define what the dolomite phenomenon is, delimiting its global extent, and establishing its relationship with other edaphic phenomena on serpentine and gypsum. To achieve it, in addition to the information compiled by the authors in previous research, an extensive review relative to this topic was performed. This study's results showed that the "dolomite phenomenon" occurs globally and is evidenced through the appearance of an endemic flora on nutrient-poor soils with high levels of magnesium. Dolomite habitats cause adaptations in plants to be more recognisable than others occurring on more bizarre rocks. Unfortunately, they have been poorly studied from an ecological, evolutionary and conservational point of view. Therefore, the definition of its universal demarcation and characteristics becomes necessary. The present review is a starting point to reach this goal.

Abstract: For botanists and ecologists, the close link between some plants and substrates, such as serpentine or gypsum, is well known. However, the relationship between dolomite and its flora has been much less studied, due to various causes. Its diffuse separation from limestone and the use of a vague approach and terminology that, until now, no one has tried to harmonize are among these reasons. After carrying out an extensive review, completed with data on the distribution of plants linked to dolomite, the territories in which this type of flora appears at a global level were mapped using a geographic information system software. In addition, data on soils were collected, as well as on their influence on the ionomic profile of the flora. These data were completed with the authors' own information from previous research, which also served to assess these communities' degree of conservation and the genetic diversity of some of their characteristic species. The results showed that the so-called "dolomite phenomenon" is widely represented and is clearly manifested in the appearance of a peculiar flora, very rich in endemisms, on dry soils, poor in nutrients, and with a high Mg level. Although dolomite habitats cause adaptations in plants which are even more recognizable than those of other rock types, they have not been widely studied from an ecological, evolutionary, and conservation point of view because, so far, neither their characteristics nor their universal demarcation have been precisely defined.

Keywords: glade; dolostone; serpentine; gypsum; Mg; endemism; plant ionomic

1. Plants on Rich-Magnesium Dolomite Barrens: A Global Phenomenon

According to Cooper and Etherington [1], the suggestion that Ca:Mg ratio is an important factor in plant growth was first made by Loew and May [2]. This relationship may help to understand plants narrowly linked to a specific substrate along a wide gradient ranging



Citation: Mota, J.; Merlo, E.; Martínez-Hernández, F.; Mendoza-Fernández, A.J.; Pérez-García, F.J.; Salmerón-Sánchez, E. Plants on Rich-Magnesium Dolomite Barrens: A Global Phenomenon. *Biology* **2021**, *10*, 38. https://doi.org/10.3390/biology 10010038

Received: 6 December 2020 Accepted: 5 January 2021 Published: 8 January 2021

Publisher's Note: MDPI stays neutral with regard to jurisdictional claims in published maps and institutional affiliations.



Copyright: © 2021 by the authors. Licensee MDPI, Basel, Switzerland. This article is an open access article distributed under the terms and conditions of the Creative Commons Attribution (CC BY) license (https://creativecommons.org/licenses/by/4.0/). from ultramafic rocks, in which Mg predominates over the Ca, to gypsum, where the opposite occurs. Limestone and dolomite can be found between these two extremes. Dolomite is a carbonate rock composed of calcium magnesium carbonate, typically CaMg(CO₃)₂. The mineral that mainly composes it is also called Dolomite. For that reason, some geologists prefer to name this rock dolostone avoiding confusion between both terms. However, this is not the only disputable issue. The boundaries between what a limestone and a

dolostone are can also be diffuse. According to Chilingar and colleagues [3], limestone is a sedimentary rock containing more than 50% of calcite and dolomite, with a dominance of the former; in the case of dolostone, dolomite is predominant. Obviously, there is a gradient between both types of rocks that leads to a discussion about dolomitic limestone and calcitic dolomite. Considering these criteria, the end-member dolomite (without any particular qualification) contains more than 90% of the mineral dolomite.

Dolomite rocks or dolostones are widely distributed over the planet's surface [4], although they do not always appear clearly differentiated from limestone in available geological cartography. This imprecision does not affect other types of rock such as gypsum or ultramafic rocks, which are much better registered in geological cartography [5], but it does hinder the study of dolomitic flora and vegetation (e.g., [6,7]). Despite this, there are numerous publications that mention plant communities associated with dolomite and dolomitic limestone (e.g., [1]). All of them recognize the influence of this type of rocks both on flora and vegetation, and on the landscape [8]. However, the study of what some researchers have called the "dolomitic phenomenon" [9–11] is not an easy task, considering the heterogeneity of habitats included. Indeed, Mota [12] distinguishes up to seven rocky environments with dolomite-associated vegetation. Among all of them, perhaps cliffs are the most universally widespread and homogeneous, because gravity is the prevailing ecological factor, due to its verticality [13]; such environments also comprise several associated microenvironments (overhangs, vaults, and ledges) which harbour different types of plant communities. Debris or stony grounds are frequent at the foot of these cliffs, more or less mobile depending on the slope, caused by mechanical weathering, which give rise to highly specialized plant communities [14]. Although not as markedly as in cliffs, gravity plays a very important role in these habitats, especially because it reduces the availability of water, thus the chemical composition of the rock is not as decisive as in other places [12]. However, so-called sweeps or glades are those habitats in which the link between plants and dolostone is most exacerbated. The difficulty of using these terms, in an international context, lies in that they have been used imprecisely and almost always to refer to vegetation types in North America [8,15]. The "typical" dolomite barrens (an extent of land sparsely vegetated) are well defined by their lithology (dolostone, marly dolomites or dolomitic marbles), tectonics (affected by strike-slip faults), the predominant texture of their soils (fragmented rocks ranging from centimetre to micrometre sizes) and by the frequent effect of strong erosive and meteorization processes (thermal cycles, karstic dissolution) which often leads to ruiniform reliefs [16]. Flora extraordinarily rich in endemic species appears in association with these strongly weathered bedrock outcrops, as in gypsum and serpentine areas, although it has been much less studied.

Paraphrasing Goethe "We see only what we know", and thus, the objectives of this research are to:

- 1. Define as precisely as possible what the so-called dolomite phenomenon is (dolomite edaphism, dolomitophily)
- 2. Delimit its global extent
- 3. Establish its relationship with other edaphic phenomena in which Ca:Mg ratio is decisive with the aid of:
 - 3a The edaphic characterization of the substrates in which it occurs and
 - 3b The ionomic composition of plants that grow on them and the known mechanisms that explain homeostasis and the efficiency of Mg's use in plants (as a major element in dolomite)

4. Raise issues related to the conservation and genetic diversity of this type of flora, very rich in endemisms, many of which are local and threatened.

2. Definition of the Dolomite Phenomenon

Despite their geographical amplitude and geomorphological and climatic heterogeneity, there are a number of features that are common to all descriptions of the vegetation associated with dolomite. These traits can assist in delimiting the dolomite phenomenon (dolomitophily or dolomite edaphism, sensu Mota, and colleagues [17,18]).

- 1. There are patches of exposed dolomite (or dolomitic marble or dolomitic limestone) bedrock, associated with thin and undeveloped soils, on which they become frequently disaggregated rock fragments providing a gravelly or even sandy appearance to their surface [19–21]. The pebble or even sandy appearance of these soils results from the fact that they occur in heavily tectonized areas [17]. This geological process is associated with another climate process that also contributes to generating such debris by the mechanical breakdown of the rock, promoting brecciation, disintegration, and the formation of dolomitic sands. Frost shattering [22] and the thermal expansion of these rocks at high temperatures [23] appear to be the dominant local weathering processes. These features lead to strong edaphical stress and prevent the surrounding vegetation, usually conifer forests, from succession and closure.
- 2. As dolomite rocks are relatively slowly weathered, these soils are usually shallower, can thus hold less water and by way of consequence, have a lower capacity for nutrient supply. This feature is accentuated in south-facing, and frequently steep slopes and ridges which, together with the textural characteristics of the soil (from pebbly silt loam to coarse rubble) and high insolation, promotes erosion and drainage. At least in areas with a Mediterranean climate, summer soil moisture levels are extremely low. In general, glades are drought-prone, which offers conditions hostile to not adapted plants; consequently, they represent sharp and obvious discontinuities with the nearby vegetation [24].
- 3. Dolomite soils show a soil exchange complex which is dominated by Ca and Mg, but they differ chemically from their non-carbonate counterparts primarily in that they have a higher pH, and lower Fe, P and K. Moreover, these soils are unlike limestone-derived ones in their highest proportion of Mg [10,17]. In general, these are nutrient-poor soils with low water retention capacity, which makes these communities unproductive in relation to the surrounding vegetation.
- 4. Such a habitat calls for specialized adaptations, promoting endemism [25,26]. In these microclimate-soil areas, there are species which are very rare or absent in other places and, in many cases, have a marked relic character, likely due to a lack of severe competition. This is because they disproportionally contribute to regional plant diversity [27], especially in biodiversity hotspots [17,28–30].
- 5. This type of communities is, almost always, easily identifiable due to the physiognomic features and the adaptations shown by the plants composing them. Such adaptations are a consequence of an adaptive convergence process. In most cases, these are open dwarf communities dominated by tough perennial herbs which form flat mats and cushions, frequently silvery white-haired. Some authors have highlighted their convergent adaptive appearance with the dune vegetation [31,32].

3. The Extent of the Dolomite Phenomenon

According to the references found, edaphism on dolomite is widespread, as is the case with that related to gypsum and serpentine. In the USA, several authors have used terms such as barren, glades, limestone prairies, and xeric limestone prairies (XLPs) to refer to different types of open communities associated with exposed bedrock among which dolomites are frequent (e.g., [24]). Baskin and colleagues [15] attempted to resolve inconsistencies in the use of such terms by restricting them to those substrates developed on calcareous bedrock and adding that many of them are extremely high in magnesium. In

addition, so as to distinguish these barrens from those derived from serpentine and diabase, with comparable or higher Mg levels, they mention the alkaline pH of the dolomites in contrast to that acidic of serpentines.

Curiously, American barrens and glades have not been clearly related to one of the most iconic forests in North America, the bristlecone pine forests, developed mostly on dolomite [8]. The reason for this may be that these are forests in the Alpine region, subjected to very different climatic conditions from other types of barrens and glades. However, that relationship is undeniable, as Billings [33] recognized when pointing out the "desert-like" dolomite barrens as the sharp distinction in vegetation and flora of the White Mountains. Plant communities linked to dolomites have also been mentioned in Central Europe. This relationship was baptized as the "dolomite phenomenon", including the vegetation types which were formed under the influence of dolomite [9,11,34]. To the south, in the circum-Mediterranean area, especially in middle and high mountain areas, this geobotanical phenomenon is clearly visible from the Baetic ranges to the Taurus Mountains [35,36], with extraordinary representations in the Balkans [37–39], Crete [40] and also in the Rif and the Middle Atlas [21,41]. The Alps, the Apennines and the Madonia (Sicily) show many endemisms restricted to this type of habitat [42]. Interestingly, this phenomenon has not been expressly mentioned in the Dolomitic Alps [43], perhaps since it is not as accentuated as in the rest of the mountains mentioned, of a more xeric and Mediterranean nature. In all these territories, the areas richest in endemic plants, associated with dolomite, coincide with those of great tectonic activity. In the Baetic ranges (Spain), the coincidence that exists between the dolomitic outcrops richest in endemisms, many of them local, and the distribution of the Tortonian and Quaternary faults [44] is surprising; the same occurs throughout the Mediterranean basin [45].

In the southern hemisphere, the dolomite phenomenon or dolomitophily (according to Mota and colleagues [17]), has been noted in South Africa [7,26,46] and, to a lesser extent, in Australia and Tasmania [31]. There are also allusions to South America, although not very precise [47]. In Asia there are no excessively specific references, but it seems to occur in some mountains in eastern Anatolia, in the Irano-turanian region [48], and also in Tibet and Himalaya [49–51]. However, in the latter territories it is not easy to separate the presence of dolomite and dolomite marbles from that of various types of ultramafic igneous rocks. In the eastern part of Asia, vegetation associated with different types of karst related to limestone and dolomite is mentioned, although under a tropical climate [6]. This circumstance highlights the importance of not only lithology, but also geomorphology and weathering, to explain the relationship between plants and magnesium rocks [17,34].

Therefore, climate is another element to take into account when considering edaphism on dolomite, and not merely in terms of rainfall. This geobotanical phenomenon has been alluded to in the White Mountains of California, in the Alps, and in several Mediterranean mountains. All these territories are characterized by their very cold winters, a trait they share with the so-called "alvars". Alvars are globally uncommon ecosystems distinctive for their unusual plant species' composition and natural openness (open scraped alvar) [52]. They are present on thin or nearly absent soils underlain by flat limestone or dolomitic bedrock [52]. They are documented in Scandinavia, the northern parts of the United States, and Canada [53]. Despite the northern latitude of these ecosystems, they contain a good number of threatened and endemic species [54]. Due to their special features, bedrock that restricts drainage, they are subject to extreme variations in moisture availability that range from drought conditions to periodic flooding [52]. Alvars are widely distributed, including areas of Greenland [55].

Definitely, although the data for dolomite edaphism are much more imprecise than for serpentine or gypsum, there is no doubt that it is a global phenomenon (see above references) when comparing the documented distribution of these three geobotanical phenomena (Figure 1).

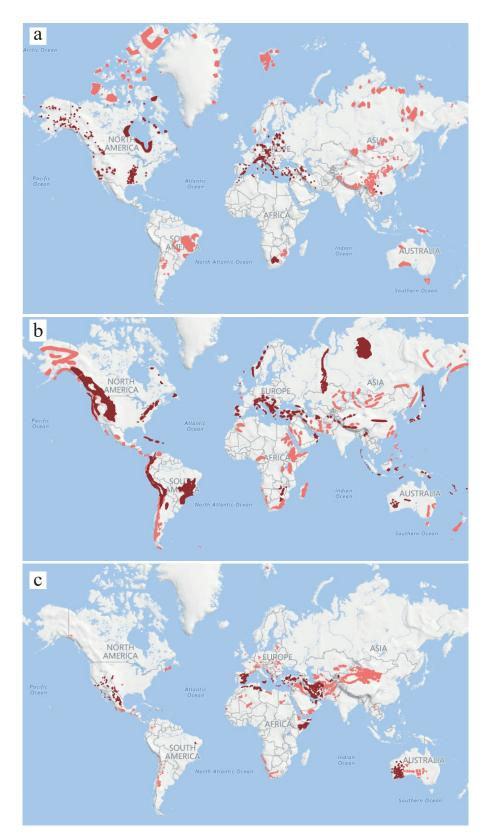


Figure 1. Worldwide distribution of: (**a**) dolomite outcrops; in dark those in which there is associated dolomiticolous flora (based on [56–58] and other references in the main text); (**b**) outcrops of ultramafic rocks; in dark those in which hyperaccumulator plants have been detected, especially Ni (based on [59–61]); (**c**) gypsum outcrops; in dark those in which associated gypsophile flora has been documented [62,63].

4. Dolomitophily and Other Ca:Mg Edaphisms

4.1. Dolomitic Soils

Dolomite glade soils are characterized by being shallow and poorly developed overlying massive bedrock, a higher albedo, sandy texture, poor water retention capacity, alkaline pH (almost always higher than 8), and low MO, N, and P contents [64–69]. High pH values and low soil moisture contents are the main environmental factors which impair nutrient mobility in calcareous soils [70]. Phosphorus (P) was considered to be one of the key factors for plant productivity on calcareous and gypsum soils, acting as a co-limiting element together with N [6,71,72]. In fact, phosphate-treated dolomite soils significantly increased their productivity with respect to untreated dolomite soils [64].

In dolomitic outcrops from S of Spain, Carreira and colleagues [66] found that P availability for plants markedly changes along with soil and ecosystem development, from open scrub communities to forests. In the former, the geochemical system in which carbonate is dominant, P is immobilized by Ca; yet, along the vegetal succession, it develops into a system controlled by Fe and Al oxides, coupled with the recycling of P through organic matter. According to Campillo and colleagues [67], these changes associated with plant succession affect not only P, but also MO, K, and N, in addition to water retention capacity. Regarding the latter parameter, recent research has revealed that carbonate rocks store measurable amounts of water compatible with extraction and use by plants' roots. Although available water content (AWC) is very low, (around 5 mg g⁻¹ per dolostone), it might be sufficient to maintain plant hydration under prolonged drought [73,74].

Table 1 allows for the comparison of the aforementioned parameters, as well as others, which serve to define this type the dolomite soils. Among these, both their high percentage in carbonates, which is frequently above 60%, and their exchange complex dominated by Ca and Mg stand out (see references above). The proportions of Ca:Mg in dolomite are intermediate between serpentine and gypsum, and very close to those of limestone. As far as pH is concerned, among all the soil types mentioned before, the highest values (8.3) were found for dolomite and the lowest (6.8) for ultramafic [17].

Table 1. Textural and chemical parameters mean values (or ranges) of dolomitic soils and others (ultramafic, limestone, and gypsum) with which they have been compared according to the references used here. Gravel, sand, silt, clay, carbonates, organic carbon (OC), N, Ca, and Mg in %; cation-exchange capacity (CEC), Ca²⁺, Mg²⁺, Na⁺, and K⁺ in cmolc kg⁻¹; WR = water retention capacity. * includes silt + clay.

	n	Gravel	Sand	Silt	Clay	рН	Carbonates	OC %	N (%)	Ca (%)	Mg (%)	Ca:Mg	CEC	EC	Ca ²⁺	Mg ²⁺	Na ⁺	K+	WR
Dolomite																			
[25]						7.5				6.89	0.999								
[11]	5					7.68	67.87			16.2	7.3	2.22							
[67]	4	42.61	71.9	21.00	7.53	8.6	85.43	1.22	0.07						12.63	5.75	0.05	0.11	9.65
[65,66]	4	49.5-86.5	85.8–92.6		1.5-3.8	7.5-8.5	69.4			18.6	10.5	1.77	1.53 - 10.6						
[64]	4					7.5-8.2	25.4	2.23							32.5	6.22	0.29	0.59	8.2
[75]	1		63.7	34.1	2.2	8.0-8.1							14.3		11.5	3.4	0.1	0.4	
[7]	5					7.6				1.18	0.5296	2.2	20.2						
[76]	2					8.2			0.1	21.9	11.9	1.84							2.7
[68]	14	44.43	51.21		48.79 *	8.2	77.89	3.13	0.26	16.17	10.05	1.61	13.21	1.16			0.04	0.2	6.95
[17]	15					7.94				10.92	5.98	2.56							
Ultramafic																			
[25]	6					6.5				0.918	0.999	0.92							
[17]	10					6.81				8.21	12.32	0.86							
Gypsum																			
[68]	10	14.65	17.77		82.23 *	8.2	31.64	0.54	0.07	17.52	1.37	37.69	9.02	2.59			0.13	0.23	15.47
Limestone																			
[25]	3					7.3				0.77	0.02								
[11]	15					7.53	54.24			25.74	0.31	95.61							
[17]	14					7.73				24.28	2.89	11.3							

4.2. Ionomic Aspects

Recent research suggests that knowledge of plant ionome is a key aspect to globally understand the ecosystems of the Earth [77,78]. Much of the research has been focused on this aspect in serpentine plants (e.g., [79,80]) and gypsum (e.g., [72,81]). Attention has been focused on several elements, often considered key, and on their ratios. This is the case of C:N or N:P:K. ratios. For the latter three elements, the diagrams of Olde Venterink and colleagues [82] have helped to understand the limitations that each of these nutrients can pose for plant growth [83,84]. N:P ratio has also been widely used [85], for which an optimal range of 10–20 was indicated. Values above or below these might indicate N or P deficiency, respectively [86]. However, nutrient concentrations and N:P ratios varied widely among the species and sites [85]. Table 2 shows the values of this relationship for several plants that grow on dolomite. In them, dolomitophiles (with a close relationship with dolomite) have been distinguished from non-dolomitophiles [17]. As in Figure 2, P seems to be the most limiting nutritional element in this type of soil. Probably, the affinity of this type of plants for dolomite may be due to the fact that they are more tolerant to these low P levels [66], among other causes. In fact, the values for this element in these plants (0.072% over dry weight) are far below the mean values that are interpreted as normal (0.102% over dry weight [85]; 0.123% DW [77]; 0.195% DW [87]), although they fall within the wide range established by Kattge and colleagues [77]. In the case of N, the values are only slightly below the means and, unlike P, there are no significant differences between dolomitophytes and non-dolomitophytes (Table 2). The triplots in Figure 2 (and Table 2) show that this P limitation also occurs in plants growing on gypsum as the high proportion of S could make it difficult for plants to acquire P [88]. However, the same is not true in serpentine, where NPK values seem to be more balanced (Figure 2); the same can be said for N:P ratio, which falls within the range indicated by Gosewell and Koerselman [85] (Overall means were 13.3 mg g^{-1} for the concentration of N (Nconc), 1.02 mg g^{-1} for Pconc, and 13.3 for N:P ratio; see Table 2), although in this case it should be noted that few data are available in this regard (but see [79,80,89]).

Table 2. Mean values for N, P, K, N:P, Ca, Mg, S, and Ca:Mg (standard deviation in parentheses) for plants growing in the
dolomites of the Baetic mountain ranges [90,91] and Hungary [10], serpentine [79,89], and gypsum [18,72,92,93].

		n	Ν	Р	K	N:P
Dolomite_Baetic	Non-Dolomitophytes	142	1.71 (0.82)	0.12 (0.07)	0.82 (0.53)	15.76 (7.14)
	Dolomitophytes	90	1.69 (0.45)	0.07 (0.02)	0.82 (0.19)	25.43 (10.83)
	All	232	1.70 (0.72)	0.11 (0.06)	0.82 (0.45)	18.91 (9.65)
Serpentine		67	1.59 (0.9)	0.14 (0.09)	0.82 (0.07)	12.08 (4.84)
Gypsum		73	2.34 (0.91)	0.09 (0.05)	1.23 (0.69)	30.30 (13.96)
		n	Ca	Mg	S	Ca:Mg
Dolomite_Baetic	Non-Dolomitophytes	142	2.24 (1.94)	0.46 (0.26)	0.24 (0.32)	4.76 (3.13)
	Dolomitophytes	90	1.98 (0.72)	0.71 (0.37)	0.19 (0.20)	2.95 (2.95)
	All	232	2.15 (1.65)	0.54 (0.32)	0.22 (0.29)	4.17 (2.73)
Dolomite_Hungar	У	28	1.06 (0.44)	0.31 (0.08)	0.32 (0.16)	3.35 (1.19)
Limestone_Hunga	iry	27	1.39 (0.61)	0.26 (0.12)	0.31 (0.17)	6.00 (3.12)
Serpentine	-	109	0.43 (0.11)	0.24 (0.12)	0.22 (0.07)	2.16 (1.03)
Gypsum		123	4.87 (3.13)	0.80 (0.77)	2.69 (2.43)	12.36 (20.08)

In the case of serpentine, together with the presence of heavy metals, Ca:Mg ratio has been widely used to interpret the so-called serpentine syndrome and to understand the limitations that plants may suffer in these soils [94–96]. As already noted, this relationship is considered key to understanding the link between plants and some types of rock. Mota and colleagues [18] have suggested that the relationship between both elements in plant tissues may serve to approximate a geoecological theory or, at least, to explain not only the edaphism of serpentine, but also that of dolomite and gypsum. These edaphisms can be ordered in a series ranging from lowest to highest Ca:Mg ratio, in serpentine (ultramafic

rocks), dolostone, limestone, and gypsum; this gradient can also be recognized on the ground (Table 1). In the case of gypsum, Merlo and colleagues [72] have incorporated a new element into the discussion: S, very abundant in this type of soils and not so in those of dolomite and serpentine. Sulphur is now recognized as the fourth major plant nutrient after N, P, and K globally [97]. Ca:Mg:S ratio can help differentiate the geo-ecological niche of plants in these three soil types. This relationship may also be represented in ternary plots, as in the case of N:P:K ratio. In this, the lines that mark the limitations for one or the other element have been drawn according to the values established by Merlo and colleagues [72]. According to this analysis, S seems to be the candidate element to limit the growth of plants in dolomite from the Baetic ranges, although this fact is not so intense when analyzing dolomite and limestone from the Hungarian Middle Mountain-Range [10], probably because of the different climatic conditions, especially as regards its greater amount of precipitation. In the case of gypsum, Mg is the main candidate for a limiting element whose scarcity would have to be tolerated by plants. However, Mg contents of gypsum plants are not particularly low. The increase in Ca concentration, up to a certain level, also increases the absorption rates of Mg (and also K), although if the increase is very high, it may compete with its absorption [98]. In the case of serpentine plants, Ca is the one element that could impose growth restrictions (Figure 3). In this latter case, Mg could replace Ca as an osmotic element to maintain plant growth, as demonstrated in Arabidopsis *thaliana* [99]. Mg requirements for optimal plant growth range from $1.5-3.5 \text{ g kg}^{-1}$ in vegetative parts, and between 125 mM and 8.5 mM in soils in order to achieve sufficient supply for plant growth [98]. Fekete and colleagues [10] found values in dolomite plants of 3.14 g kg⁻¹, higher than those of limestone (2.56 g kg⁻¹). In the case of dolomite plants from the Baetic mountain ranges [68,90], Mg presented average values of 4.6 g kg⁻¹ for all species studied, although they were higher for dolomitophile species (7.1 g kg⁻¹). Although these data reinforce the physiological and molecular evidence of Mg homeostasis in plant cells [100], they also suggest adaptations such as those proposed by Tyndall and Hull [101] for plants growing on serpentine, such as a higher tolerance to low and high concentrations of Mg, a higher Mg requirement for maximum growth, mechanisms to decrease Mg absorption and Mg exclusion from leaves. The compartmentalization of ions, including Mg, in cellular organelles and in the apoplast of the cells of the tissues of the root and leaves, mainly in the vacuoles, should be added to these mechanisms. The excess may be stored in crystalline phases, which could explain the presence of dolomite (mineral) in *Helichrysum tyrrhenicum* subsp. *tyrrhenicum* [102]. In this species, weddellite (calcium oxalate) has also been found, one of the most common biomineral in higher plants. In the case of gypsophile plants, this type of crystals is common [92,103] and, although its role is still controversial, it may have to do with the excess of Ca on the ground [104]. Ca:Mg ratio is important for plant growth and becomes so narrow that, in some cases, signaling and signal transduction pathways for Ca and Mg response are common [100,105].

The knowledge of the processes in which Mg intervenes may help to understand some of the plants' adaptation mechanisms to serpentine and dolomite. For example, Mg increases the transport of sugars from the leaves to the roots, which favors the growth of the latter, modifying the root/stem ratio and increasing the water absorption surface [106–108]. In fact, many dolomitophile form silver plated buns and have small felted leaves in a way that decreases the transpiration surface [17]. The high Mg content in these habitats may imply a greater resistance of plants to high temperatures and light intensities, very frequent in those environments where they appear within this type of habitat [98]. Since temperatures that can exceed 50 °C [109] have been measured in these types of soils, whereas plant leaves hardly reach 40 °C, transpiration cooling could be the most important physiological mechanism for the adjustment of leaf temperatures below the critical temperature limit in order to avoid heat damage [110]. The most widespread adaptive syndrome in this type of plant, the dense white sericeous indumenta covering its leaves, seems to point in the same direction due to its reflective function.

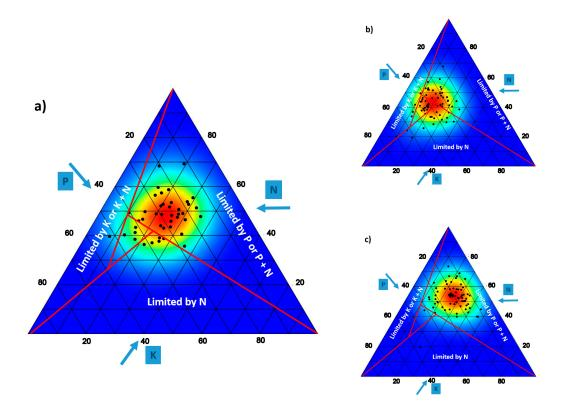


Figure 2. Ternary plot showing the stoichiometric relationship of N, P, and K foliar contents in plants living on: (a) dolomite (data from [68,90]); (b) serpentine [89]; (c) gypsum [92,93]. Lines in the graphs indicate the critical ratios of N:P (14.5), N:K (2.1), and K:P (3.4), and are based in [82]. These lines divide the plot into four sections, three of which indicate N limitation (Limited by N), P or P + N co-limitation (Limited by P or P + N) and K or K + N co-limitation (Limited by K or K + N). For the central triangle section, the N:P:K stoichiometric ratios cannot be used to determine the type of nutrient limitation or this is non-NPK limitation. For visual reasons P concentration is multiplied by a factor of 10. Arrows indicate the direction in which the axes should be read.

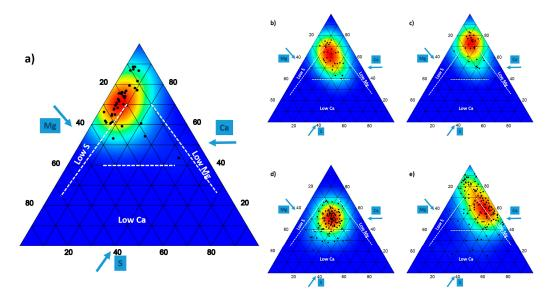


Figure 3. Ternary plot showing the stoichiometric relationship of Ca, Mg and S foliar contents in plants living on: (a) dolomite data from [68,90]; (b) dolomite [10]; (c) limestone [10]; (d) serpentine [89]; (e) gypsum [92,93]. Dashed lines in the graphs indicate the levels of deficiency for each the elements studied and are based in Merlo and colleagues [72] thresholds. For visual reasons P concentration is multiplied by a factor of 10. Arrows indicate the direction in which the axes should be read.

5. Conservation and Genetic Diversity

There are many reasons to rank many edaphic conditioned communities as priority habitats in the Directive 92/43/EEC, as is the case of the flora and vegetation associated with gypsum [111,112]. However, the same attention has not been paid to dolomitic shrublands. In the comparison made by Medina–Cazorla and colleagues [28] between the Iberian habitats of gypsum and dolomite, regarding the relevance of their conservation, authors highlight many similarities and some differences. Their peculiar floras rich in endemisms, alkaline carbonated soils, disjunct distribution and the number of their endangered species, range among the former. However, some of these characteristics are accentuated in dolomite. While in the case of gypsum, between 30–40 species can be considered exclusives to this type of soil, this figure rises to 70-80 for dolomite; nine of the species related to gypsum shrublands are included in the Spanish Red List, while there are only 39 in the case of dolomite [28]. These figures probably have everything to do with the fact that the number of local endemisms is much higher on dolomite. This high richness in endemic species also occurs in other parts of the Mediterranean basin [30,113,114] and the world [25,26], areas in which protection measures for this type of habitat have been claimed [26,42,54,113].

The disjunct distribution of dolomite outcrops conditions the island-like distribution of dolomitophile species, which can be said to respond to a "sky islands" model [115]. In this type of habitat, geographical isolation is the factor that most limits the genetic flow in this type of habitat, creating opportunities for both genetic and phenotypic divergence among populations through genetic drift [116]. As a consequence of this isolation, plants would be expected to show low levels of genetic diversity at the species level [117]. On the other hand, environmental heterogeneity between the "islands" can intensify these processes of divergence [118]. These barriers among fragmented habitat areas, both ecological and geological, frequently induce genetic differentiation [119], which would help explain the existence of high endemicity rates [120]. It is also important to consider the characteristics of dolomitophile flora. Although they may have a small population size, the effective size of populations may be larger than expected, as most dolomitophytes are perennial [90]. Moreover, these plants prefer outcrossing to selfing, at least in Baetic ranges [121]. This is what the limited data available on dolomitophile species seem to indicate. It is generally accepted that rare species tend to show low levels of genetic variability due to their small population size [122], although the existence of high genetic diversity is also possible [123]. Thus, for example, average genetic diversity levels within the population (see Table S1) are similar to those found in endemic and gypsophile species [92]. In contrast to the aforementioned species, the dolomitophile Viola cazorlensis [124], Helianthemum apenninum subsp. estevei and H. panossum [125] show higher heterozygosity values. According to the authors, this may have resulted from recent changes in genetic flow and population size. These changes could be consequence of a recent reduction in population size together with insufficient time for isolation, or extensive, recurrent gene flow [126], which could be associated with climatic fluctuations during Pleistocene.

On the other hand, the high values of population differentiation indices found in *Convolvulus boissieri* (F_{ST} : 0.395, [127]) and *Jurinea pinnata* (F_{ST} : 0.374, [68]) are similar to those found in other edaphic endemic plants, such as gypsophytes [92] and other species found in "island-like" habitats [128], which could be indicative of the low gene flow between populations. This is not surprising given the ecological and spatial profile of the species' habitat. Instead, in the case of the other species considered, such as *Viola cazorlensis*, this value is significantly low (F_{ST} : 0.134, [124]). In this species, populations might have fragmented recently, and did not have enough time to differentiate [124]. Moreover, the perennial nature of this species may have played a part in this low differentiation rate. With respect to Californian species, they also show low interpopulation differentiation values (G_{ST} ; 0.12 in *Erigeron parishii*; 0.01 and 0.07 in *Astragalus albens* and *Eriogonium ovalifolium* var. *vineum*, respectively). Low values could be explained because of the restricted distribution of the species, and the low distance among their populations [129–131].

6. Conclusions

The so-called dolomite phenomenon, also known as dolomite edaphism or dolomitophily, is widespread throughout the globe. It occurs when dolomitic rocks emerge, especially with high Mg content, and when tectonic or weathering processes generate skeletal soils, predominantly sandy or gravelly in texture, which further complicates water retention and as a result, makes them very dry. Although these types of habitats can vary greatly depending on the type of climate under which they develop, they are associated with a specific flora, also accompanied by other tolerant species. In the case of Mediterranean high mountain areas, where this phenomenon reaches its most striking expression, dwarf compact scrubs with small felted leaves predominate, disposed as a silvery mosaic of hairy rugs. In other territories the reduction in the size of the plants, the shortening of their stems in favour of root development and the presence of miniaturized leaves is also evident. Among their notable adaptations to inhabit such harsh environments, their tolerance to Mg and to the low content of soil nutrients, especially P, in addition to their resistance to hydric and thermal stresses, should be noted. The study of the ecophysiological mechanisms that underlie these adaptations could help to better understand Mg metabolism, especially in alkaline soils, very different from those on ultramafic rocks. Due to their richness in endemisms, many of them local, this type of habitat deserves greater attention from the point of view of conservation and in all areas, from the genetic to the community perspective.

Supplementary Materials: The following are available online at https://www.mdpi.com/2079-773 7/10/1/38/s1, Table S1: Population genetic parameters estimated for dolomite and reference flora.

Author Contributions: Conceptualization, J.M.; methodology, J.M., E.M.; software, J.M., E.M., F.M.-H., A.J.M.-F., E.S.-S.; validation, J.M., E.M.; formal analysis, J.M., E.M., F.M.-H.; investigation, J.M., E.M., E.S.-S.; resources, J.M., E.M.; data curation, F.M.-H., A.J.M.-F., F.J.P.-G.; writing—original draft preparation, J.M., E.M., E.S.-S.; writing—review and editing, J.M., E.M., F.M.-H., A.J.M.-F., F.J.P.-G., E.S.-S.; visualization, J.M., E.M.; supervision, J.M.; funding acquisition, J.M., E.M., A.J.M.-F. All authors have read and agreed to the published version of the manuscript.

Funding: This research was funded by the University of Almería, through "*Proyecto Puente, Plan Propio de Investigación y Transferencia* 2020 (PPUENTE20201/008- GC2018-101944-B-I00)"; by Explotaciones Río de Aguas S.L (Torralba Group), though "ECORESGYP project"; by the company Saint Gobain Placo Iberica S.A., through the "provision of services, monitoring and evaluation of the environmental restoration of the mining concessions Los Yesares, María Morales and El Cigarrón"; and by CEI·MAR, through the project "CEIJ-009: Integrated study of coastal sands vegetation (AREVEG II)".

Institutional Review Board Statement: Not applicable.

Informed Consent Statement: Not applicable.

Data Availability Statement: Data is contained within the article or supplementary material.

Acknowledgments: We thank Beatrice Antolin for reviewing the English translation of the text.

Conflicts of Interest: The authors declare no conflict of interest. The funders had no role in the design of the study; in the collection, analyses, or interpretation of data; in the writing of the manuscript, or in the decision to publish the results.

References

- 1. Cooper, A.; Etherington, J.R. The vegetation of carboniferous limestone soils in south Wales: I. dolomitization, soil magnesium status and plant growth. *J. Ecol.* **1974**, *62*, 179–190. [CrossRef]
- Loew, O.; May, D.W. The Relation of Lime and Magnesia to Plant Growth: I. Liming of Soils from a Physiological Standpoint (No. 1); US Government Printing Office: Washington, DC, USA, 1901. [CrossRef]
- 3. Chilingar, G.V.; Bissell, H.J.; Wolf, K.H. Diagenesis of carbonate rocks. In *Developments in Sedimentology*; Larsen, G., Cjilingar, G.V., Eds.; Elsevier: Amsterdam, The Netherlands, 1967; Volume 8, pp. 179–322. [CrossRef]
- 4. Warren, J. Dolomite: Occurrence, evolution and economically important associations. Earth–Sci. Rev. 2000, 52, 1–81. [CrossRef]

- Amiotte Suchet, P.; Probst, J.L.; Ludwig, W. Worldwide distribution of continental rock lithology: Implications for the atmospheric/soil CO2 uptake by continental weathering and alkalinity river transport to the oceans. *Glob. Biogeochem. Cycles* 2003, 17, 1038. [CrossRef]
- 6. Liu, Y.; Liu, C.; Rubinato, M.; Guo, K.; Zhou, J.; Cui, M. An Assessment of Soil's Nutrient Deficiencies and Their Influence on the Restoration of Degraded Karst Vegetation in Southwest China. *Forests* **2020**, *11*, 797. [CrossRef]
- 7. van Staden, N.; Siebert, S.J.; Cilliers, D.P.; Wilsenach, D.; Frisby, A.W. Floristic analysis of semi–arid mountain ecosystems of the Griqualand West centre of plant endemism, Northern Cape, South Africa. *Biodiversitas* **2020**, *21*, 1989–2002. [CrossRef]
- 8. Anderson, R.C.; Fralish, J.S.; Baskin, J.M. Savannas, Barrens, and Rock Outcrop Plant Communities of North America; Cambridge University Press: Cambridge, UK, 1999. [CrossRef]
- 9. Zólyomi, B. A középdunai flóraválasztó és a dolomitjelenség (Die Mitteldonau–Florenscheide und das Dolomitphänomen). *Bot. Közlem.* **1942**, *39*, 209–231.
- 10. Fekete, G.; Tölgyesi, G.; Horánszky, A. Dolomite versus limestone habitats: A study of ionic accumulation on a broader floristic basis. *Flora* **1989**, *183*, 337–348. [CrossRef]
- 11. Kun, A.; Tóth, T.; Szabó, B.; Koncz, J. A dolomitjelenség: Közettani, talajtani és növényzeti összefüggések. (The dolomite phenomenon: Relations among rocks, soils and vegetation). *Bot. Közlem.* **2005**, *92*, 1–25.
- 12. Mota, J.F. Vegetación de escarpes, gleras y rocas. In *Proyecto Andalucía Botánica V*; Publicaciones Comunitarias: Sevilla, Spain, 2007; Volume 24, pp. 139–162.
- 13. Larson, D.W.; Matthes, U.; Kelly, P.E. *Cliff Ecology: Pattern and Process in Cliff Ecosystems*; Cambridge University Press: Cambridge, UK, 2005.
- 14. Mota, J.F.; Peñas, J.; Cabello, J. Scree and ruderal weed vegetation of Andalusian highlands (south Spain). *Fitosociologia* **1997**, *32*, 229–237.
- 15. Baskin, J.M.; Baskin, C.C.; Chester, E.W. The Big Barrens Region of Kentucky and Tennessee: Further observations and considerations. *Castanea* **1994**, *59*, 226–254.
- 16. Migoń, P.; Duszyński, F.; Goudie, A. Rock cities and ruiniform relief: Forms–processes–terminology. *Earth–Sci. Rev.* 2017, 171, 78–104. [CrossRef]
- 17. Mota, J.F.; Medina-Cazorla, J.M.; Navarro, F.B.; Pérez-García, F.J.; Pérez-Latorre, A.; Sánchez-Gómez, P.; Torres, J.A.; Benavente, A.; Blanca, G.; Gil, C.; et al. Dolomite flora of the Baetic Ranges glades (South Spain): A review. *Flora* **2008**, *203*, 359–375. [CrossRef]
- Mota, J.F.; Garrido-Becerra, J.A.; Merlo, M.E.; Medina-Cazorla, J.M.; Sánchez-Gómez, P. The Edaphism: Gypsum, Dolomite and Serpentine Flora and Vegetation. In *The Vegetation of the Iberian Peninsula*; Plant and Vegetation series; Loidi, J., Ed.; Springer: Berlin/Heidelberg, Germany, 2017; Volume 3, pp. 277–354. [CrossRef]
- 19. Molero-Mesa, J.; García-Martínez, E. Resumen fitosociológico de la vegetación de Sierra Nevada. Cuad. Gec. 1983, 11, 215–266.
- 20. Mota, J.F.; Valle, F.; Cabello, J. Dolomitic vegetation of South Spain. Vegetatio 1993, 109, 29-45. [CrossRef]
- 21. Taleb, M.S.; Fennane, M. Vascular Plant Communities of Morocco; Geobotany Studies Series; Springer International Publishing: New York, NY, USA, 2019. [CrossRef]
- 22. LaMarche, V.C. Rates of Slope Degradation as Determined from Botanical Evidence, White Mountains, California; US Government Printing Office: Washington, DC, USA, 1968. [CrossRef]
- 23. Luque, A.; Leiss, B.; Alvarez-Lloret, P.; Cultrone, G.; Siegesmund, S.; Sebastian, E.; Cardell, C. Potential thermal expansion of calcitic and dolomitic marbles from Andalusia (Spain). *J. Appl. Crystallogr.* **2011**, *44*, 1227–1237. [CrossRef]
- 24. Lawless, P.J.; Baskin, J.M.; Baskin, C.C. Xeric limestone prairies of eastern United States: Review and synthesis. *Bot. Rev.* 2006, 72, 235–272. [CrossRef]
- 25. Allison, J.R.; Stevens, T.E. Vascular flora of Ketona dolomite outcrops in Bibb County, Alabama. Castanea 2001, 66, 154–205.
- 26. Frisby, A.W.; Siebert, S.J.; Struwig, M.; Cilliers, D.P. Plant endemism in Griqualand West, South Africa. S. Afr. J. Bot. 2019, 124, 127–137. [CrossRef]
- 27. Cacho, N.I.; Strauss, S.Y. Occupation of bare habitats, an evolutionary precursor to soil specialization in plants. *Proc. Natl. Acad. Sci. USA* **2014**, *111*, 15132–15137. [CrossRef]
- 28. Medina-Cazorla, J.M.; Gil de Carrasco, C.; Merlo, M.E.; Martínez-Hernández, F.; Garrido-Becerra, J.A.; Salmerón-Sánchez, E.; Mendoza-Fernández, A.; Pérez-García, F.J.; Mota, J.F. The dolomite shrublands of the *Convolvuletalia boissieri* order and their preservation by means of the Habitats Directive. *Acta Bot. Gall.* **2010**, *157*, 611–625. [CrossRef]
- 29. Hulshof, C.M.; Spasojevic, M.J. The edaphic control of plant diversity. Glob. Ecol. Biogeogr. 2020, 29, 1634–1650. [CrossRef]
- 30. Buira, A.; Fernández-Mazuecos, M.; Aedo, C.; Molina-Venegas, R. The contribution of the edaphic factor as a driver of recent plant diversification in a Mediterranean biodiversity hotspot. *J. Ecol.* **2020**. [CrossRef]
- 31. Reid, J.B.; Hill, R.S.; Brown, M.J.; Hovenden, M.J. Vegetation of Tasmania; CSIRO Publishing: Clayton, Victoria, Australia, 1999.
- 32. Merlo, M.E.; Mota, J.F.; Sánchez-Gómez, P. Ecofisiología y adaptaciones de las plantas vasculares a las características físicas y químicas de sustratos especiales. In *Diversidad Vegetal de las Yeseras Ibéricas*; Mota, J.F., Sánchez-Gómez, P., Guirado, J.S., Eds.; ADIF–Mediterráneo Asesores Consultores: Almería, Spain, 2011; pp. 51–74.
- 33. Billings, W.D. Alpine phytogeography across the Great Basin. Great Basin Nat. 1978, 2, 105–117.
- 34. Ritter-Studnička, H. Reliktgesellschaften auf Dolomitböden in Bosnien und der Hercegovina. *Vegetatio* **1967**, *15*, 190–212. [CrossRef]

- 35. Parolly, G.; Hein, P. *Arabis lycia* (Cruciferae), a new chasmophyte from the Taurus Mts, Turkey, and notes on related species. *Willdenowia* **2014**, *30*, 293–304. [CrossRef]
- Parolly, G. The high-mountain flora and vegetation of the western and central Taurus Mts.(Turkey) in the times of climate change. In *Climate Change Impacts on High–Altitude Ecosystems*; Öztürk, M., Hakeem, K., Faridah-Hanum, I., Efe, R., Eds.; Springer: Cham, Switzerland, 2015; pp. 99–133. [CrossRef]
- 37. Ritter-Studnyka, H. Flora i vegetacija na dolomitima Bosne i Hercegovine, I, Konjic. God. Biol. Inst. U Sarajevu 1956, 9, 73–122.
- 38. Ritter-Studnyka, H. Flora i vegetacija na dolomitima Bosne i Hercegovine, II i III, Dalja okolina Konjica, kompleks Drvara i dva manja natazigta u Bosni. *God. Biol. Inst. U Sarajevu* **1957**, *10*, 129–161.
- 39. Ritter-Studnyka, H. Flora i vegetacija na dolomitima Bosne i Hercegovine, IV, Lastva kod Trebinja. *God. Biol. Inst.* **1959**, *12*, 137–186.
- 40. Vogiatzakis, I.N.; Griffiths, G.H. A GIS–based empirical model for vegetation prediction in Lefka Ori, Crete. *Plant Ecol.* **2006**, *184*, 311–323. [CrossRef]
- 41. El Abidine, A.Z.; Lamhamedi, M.S.; Taoufik, A. Relations hydriques des arbres sains et dépérissants de *Cedrus atlantica* M. au Moyen Atlas Tabulaire au Maroc. *Geo–Eco–Trop* **2013**, *37*, 157–176.
- Brullo, C.; Brullo, S.; Giusso, G. Considerations on the endemic flora of Sicily. In *Islands and Plants: Preservation and Understanding of Flora on Mediterranean Islands. Proceedings of the 2nd Botanical Conference in Menorca. Proceedings and Abstracts*; Cardona Pons, E., Estaún Clarisó, I., Comas Casademont, M., Fraga i Arguimbau, P., Eds.; Institut Menorquí d'Estudis: Menorca, Spain, 2013; pp. 177–199.
- 43. Pignatti, E.; Pignatti, S. Plant life of the Dolomites; Springer: Berlin/Heidelberg, Germany, 2014. [CrossRef]
- 44. Sanz de Galdeano, C.; López-Garrido, A.C. Las fallas tortonienses a cuaternarias entre Granada y la Costa: El límite occidental del Nevado–Filábride y de las unidades alpujárrides inferiores. *Rev. Soc. Geol. Esp.* **2000**, *13*, 519–528.
- 45. Papadopoulos, G.A.; Gràcia, E.; Urgeles, R.; Sallares, V.; De Martini, P.M.; Pantosti, D.; González, M.; Yalciner, A.C.; Mascle, J.; Sakellariou, D.; et al. Historical and pre-historical tsunamis in the Mediterranean and its connected seas: Geological signatures, generation mechanisms and coastal impacts. *Mar. Geol.* **2014**, 354, 81–109. [CrossRef]
- 46. Matthews, W.S.; Van Wyk, A.E.; Bredenkamp, G.J. Endemic flora of the north–eastern Transvaal escarpment, South Africa. *Biol. Conserv.* **1993**, *63*, 83–94. [CrossRef]
- 47. Cantero, J.J.; Sfragulla, J.; Nuñez, C.; Mulko, J.; Bonalumi, A.; Amuchastegui, A.; Barzoza, G.E.; Chiarini, F.; Ariza Espinar, L. Vegetación de afloramientos carbonáticos de montañas del centro de Argentina. *Bol. Soc. Argent. Bot.* **2014**, *49*, 559–580. [CrossRef]
- 48. Naqinezhad, A.; Esmailpoor, A. Flora and vegetation of rocky outcrops/cliffs near the Hyrcanian forest timberline in the Mazandaran mountains, northern Iran. *Nord. J. Bot.* **2017**, *35*, 449–466. [CrossRef]
- 49. Dickoré, W.B.; Nüsser, M. Flora of Nanga Parbat (NW Himalaya, Pakistan): An annotated inventory of vascular plants with remarks on vegetation dynamics. *Englera* 2000, *19*, 3–253. [CrossRef]
- 50. Shrestha, M.R.; Rokaya, M.B.; Ghimire, S.K. Vegetation Pattern of Trans–Himalayan Zone in the North–West Nepal. *Nepal J. Plant Sci.* 2005, *1*, 129–135.
- 51. Nowak, A.; Nowak, S.; Nobis, M.; Nobis, A. Vegetation of rock clefts and ledges in the Pamir Alai Mts, Tajikistan (Middle Asia). *Cent. Eur. J. Biol.* **2014**, *9*, 444–460. [CrossRef]
- 52. Neufeld, R.; Hamel, C.; Friesen, C. Manitoba's endangered alvars: An initial description of their extent and status. *Can. Field Nat.* **2019**, *132*, 238–253. [CrossRef]
- 53. Belcher, J.W.; Keddy, P.A.; Catling, P.A. Alvar vegetation in Canada: A multivariate description at two scales. *Can. J. Bot.* **1992**, *70*, 1279–1291. [CrossRef]
- 54. Catling, P.K.; Catling, P.M.; Cayouette, J.; Oldham, M.; Ford, B.; Hamel, C.; Friesen, C. Canadian alvars and limestone barrens: Areas of "Special Conservation Concern" for plants. *Can. Bot. Assoc. Bull.* **2014**, *47*, 9–11.
- 55. Damsholt, K. Liverworts collected during the Norwegian east Greenland expeditions 1929–1933. Lindbergia 2010, 33, 92–113.
- 56. Hartmann, J.; Moosdorf, N. The new global lithological map database GLiM: A representation of rock properties at the Earth surface. *Geochem. Geophys.* **2012**, *13*. [CrossRef]
- 57. Goldscheider, N.; Chen, Z.; Auler, A.S.; Bakalowicz, M.; Broda, S.; Drew, D.; Hartmann, J.; Jiang, G.; Moosdorf, N.; Stevanovic, Z.; et al. Global distribution of carbonate rocks and karst water resources. *Hydrogeol. J.* **2020**, *28*, 1–17. [CrossRef]
- 58. Zhao, S.; Pereira, P.; Wu, X.; Zhou, J.; Cao, J.; Zhang, W. Global karst vegetation regime and its response to climate change and human activities. *Ecol. Indic.* 2020, *113*, 106208. [CrossRef]
- 59. Mengoni, A.; Cecchi, L.; Gonnelli, C. Nickel hyperaccumulating plants and *Alyssum bertolonii*: Model systems for studying biogeochemical interactions in serpentine soils. In *Bio-Geo Interactions in Metal-Contaminated Soils*; Springer: Berlin/Heidelberg, Germany, 2012; pp. 279–296.
- 60. Echevarria, G. Genesis and behaviour of ultramafic soils and consequences for nickel biogeochemistry. In *Agromining: Farming for Metals*; Springer: Cham, Switzerland, 2018; pp. 135–156.
- 61. Rahbek, C.; Borregaard, M.K.; Antonelli, A.; Colwell, R.K.; Holt, B.G.; Nogues-Bravo, D.; Rasmussen, C.M.; Richardson, K.; Rosling, M.T.; Whittaker, R.J.; et al. Building mountain biodiversity: Geological and evolutionary processes. *Science* **2019**, *365*, 1114–1119. [CrossRef]

- 62. Pérez-García, F.J.; Martínez-Hernández, F.; Mendoza-Fernández, A.J.; Merlo, M.E.; Sola, F.; Salmerón-Sánchez, E.; Garrido-Becerra, J.A.; Mota, J.F. Towards a global checklist of the of world gypsophytes: A qualitative approach. *Plant Sociol.* **2017**, *54*, 61–76. [CrossRef]
- 63. Pérez-García, F.J.; Akhani, H.; Parsons, R.F.; Silcock, J.L.; Kurt, L.; Özdeniz, E.; Spampinato, G.; Musarella, C.; Salmerón-Sánchez, E.; Sola, F.; et al. A first inventory of gypsum flora in the Palearctic and Australia. *Mediterr. Bot.* **2018**, *39*, 35–49. [CrossRef]
- 64. Marchand, D.E. Edaphic control of plant distribution in the White Mountains, eastern California. *Ecology* **1973**, *54*, 233–250. [CrossRef]
- 65. Carreira, J.A.; Lajtha, K.; Niell, F.X. Phosphorus transformations along a soil/vegetation series of fire–prone, dolomitic, semi–arid shrublands of southern Spain soil P and Mediterranean shrubland dynamic. *Biogeochemistry* **1997**, *39*, 87–120. [CrossRef]
- 66. Carreira, J.A.; Niell, F.X.; Lajtha, K. Soil nitrogen availability and nitrification in Mediterranean shrublands of varying fire history and successional stage. *Biogeochemistry* **1994**, *26*, 189–209. [CrossRef]
- 67. Campillo, N.; Martín, F.; Simón, M.; Iriarte, A. Cuantificación de la degradación de las propiedades de los suelos en explotaciones mineras a cielo abierto. *Edafología* 2000, 7, 31–42.
- Salmerón-Sánchez, E.; Martínez-Nieto, M.I.; Martínez-Hernández, F.; Garrido-Becerra, J.A.; Mendoza-Fernández, A.J.; Gil de Carrasco, C.; Ramos-Miras, J.J.; Lozano, R.; Merlo, M.E.; Mota, J.F. Ecology, genetic diversity and phylogeography of the Iberian endemic plant *Jurinea pinnata* (Lag.) DC. (Compositae) on two special edaphic substrates: Dolomite and gypsum. *Plant Soil* 2014, 374, 233–250. [CrossRef]
- 69. Copp, C.J. The Development of Protocols to Restore the Globally At–Risk Limestone Barrens Ecosystem. Master's Thesis, Memorial University of Newfoundland, St. John's, NL, Canada, 2014.
- 70. Baier, R. Ernährungszustand und mögliche Anpassungsmechanismen der Fichte (*Picea abies* (L.) Karst.) auf Dolomitstandorten der Bayerischen Kalkalpen: Ergebnisse eines Düngeversuches an jungen Schutzwaldsanierungspflanzen | Nutrition status and possible adaptation mechanisms of Norway spruce (*Picea abies* (L.) Karst.) On dolomite sites in the Bavarian Limestone Alps: Results from a fertilisation experiment on young plantations in protection forests. *Schweiz. Z. Fur Forstwes.* 2004, 155, 378–391. [CrossRef]
- 71. Niinemets, Ü.; Keenan, T.F.; Hallik, L. A worldwide analysis of within-canopy variations in leaf structural, chemical and physiological traits across plant functional types. *New Phytol.* **2015**, *205*, 973–993. [CrossRef]
- Merlo, M.E.; Garrido-Becerra, J.A.; Mota, J.F.; Salmerón-Sánchez, E.; Martínez-Hernández, F.; Mendoza-Fernández, A.; Pérez-García, F.J. Threshold ionic contents for defining the nutritional strategies of gypsophile flora. *Ecol. Indic.* 2019, 97, 247–259. [CrossRef]
- 73. Duursma, R.A.; Blackman, C.J.; Lopéz, R.; Martin-StPaul, N.K.; Cochard, H.; Medlyn, B.E. On the minimum leaf conductance: Its role in models of plant water use, and ecological and environmental controls. *New Phytol.* **2019**, 221, 693–705. [CrossRef]
- 74. Nardini, A.; Petruzzellis, F.; Marusig, D.; Tomasella, M.; Natale, S.; Altobelli, A.; Calligaris, C.; Floridda, G.; Cucchi, F.; Forte, E.; et al. Water 'on the rocks': A summer drink for thirsty trees? *New Phytol.* **2021**, *229*, 199–212. [CrossRef]
- 75. Wright, R.D.; Mooney, H.A. Substrate-oriented distribution of bristlecone pine in the White Mountains of California. *Am. Midl. Nat.* **1965**, *73*, 257–284. [CrossRef]
- 76. Navarro-Fernández, C.M.; Aroca, R.; Barea, J.M. Influence of arbuscular mycorrhizal fungi and water regime on the development of endemic *Thymus* species in dolomitic soils. *Appl. Soil Ecol.* **2011**, *48*, 31–37. [CrossRef]
- 77. Kattge, J.; Diaz, S.; Lavorel, S.; Prentice, I.C.; Leadley, P.; Bönisch, G.; Garnier, E.; Westoby, M.; Reich, P.B.; Wright, I.J.; et al. TRY–a global database of plant traits. *Glob. Chang. Biol.* 2011, *17*, 2905–2935. [CrossRef]
- 78. Peñuelas, J.; Fernández-Martínez, M.; Ciais, P.; Jou, D.; Piao, S.; Obersteiner, M.; Vicca, S.; Janssens, I.A.; Sardans, J. The bioelements, the elementome, and the biogeochemical niche. *Ecology* **2019**, *100*, e02652. [CrossRef] [PubMed]
- 79. Osaki, M.; Yamada, S.; Ishizawa, T.; Watanabe, T.; Shinano, T. Mineral characteristics of leaves of plants from different phylogeny grown in various soil types in the temperate region. *Plant Food Hum. Nutr.* **2003**, *58*, 117–137. [CrossRef] [PubMed]
- 80. Pope, N.; Harris, T.B.; Rajakaruna, N. Vascular plants of adjacent serpentine and granite outcrops on the deer isles, Maine, USA. *Rhodora* **2010**, *112*, 105–141. [CrossRef]
- 81. Cera, A.; Montserrat-Martí, G.; Ferrio, J.P.; Drenovsky, R.E.; Palacio, S. Gypsum–exclusive plants accumulate more leaf S than non–exclusive species both in and off gypsum. *Environ. Exp. Bot.* **2021**, *182*, 104294. [CrossRef]
- 82. Olde Venterink, H.; Wassen, M.J.; Verkroost, A.W.M.; De Ruiter, P.C. Species richness–productivity patterns differ between N-, P-, and K-limited wetlands. *Ecology* 2003, *84*, 2191–2199. [CrossRef]
- 83. Müllerová, V.; Hejcman, M.; Hejcmanová, P.; Pavlů, V. Effect of fertilizer application on *Urtica dioica* and its element concentrations in a cut grassland. *Acta Oecol.* **2014**, *59*, 1–6. [CrossRef]
- 84. Wang, M.; Moore, T.R. Carbon, nitrogen, phosphorus, and potassium stoichiometry in an ombrotrophic peatland reflects plant functional type. *Ecosystems* **2014**, *17*, 673–684. [CrossRef]
- 85. Güsewell, S.; Koerselman, W. Variation in nitrogen and phosphorus concentrations of wetland plants. *Perspect. Plant Ecol. Evol. Syst.* **2002**, *5*, 37–61. [CrossRef]
- 86. Güsewell, S. N: P ratios in terrestrial plants: Variation and functional significance. New Phytol. 2004, 164, 243–266. [CrossRef]
- 87. Kumar, V.; Sharma, A.; Bakshi, P.; Bhardwaj, R.; Thukral, A.K. Multivariate analysis on the distribution of elements in plants. *Acta Physiol. Plant.* **2018**, *40*, 187. [CrossRef]

- 88. Allahham, A.; Kanno, S.; Zhang, L.; Maruyama-Nakashita, A. Sulfur deficiency increases phosphate accumulation, uptake, and transport in *Arabidopsis thaliana*. *Int. J. Mol. Sci.* **2020**, *21*, 2971. [CrossRef] [PubMed]
- 89. Pillon, Y.; Petit, D.; Gady, C.; Soubrand, M.; Joussein, E.; Saladin, G. Ionomics suggests niche differences between sympatric heathers (Ericaceae). *Plant Soil* **2019**, *434*, 481–489. [CrossRef]
- 90. Medina-Cazorla, J.M. Conservación y Biogeografia de la Flora Dolomitófila Bética. Ph.D. Thesis, Universidad de Almería, Almería, Spain, 2015.
- 91. Mota-Poveda, J.F.; Salmerón-Sánchez, E.; Pérez-García, F.J.; Martínez-Hernández, F.; Mendoza-Fernández, A.J.; Medina-Cazorla, J.M.; Merlo, M.E. Catálago Delphi de la flora edafoendémica de los blanquizales dolomíticos béticos: Bases para su conocimiento y conservación. In *Biología de la Conservación de Plantas en Sierra Nevada: Principios y Retos Para su Preservación*; Peñas de Giles, J., Lorite, J., Eds.; Editorial Universidad de Granada: Granada, Spain, 2019; pp. 193–210, ISBN 9788433865120.
- Moore, M.J.; Mota, J.F.; Douglas, N.A.; Flores-Olvera, H.; Ochoterena, H. The ecology, assembly, and evolution of gypsophile floras. In *Plant Ecology and Evolution in Harsh Environments*; Rajakaruna, N., Boyd, R.S., Eds.; Nova Science Publishers: Hauppauge, NY, USA, 2014; pp. 97–128.
- 93. Muller, C.T.; Moore, M.J.; Feder, Z.; Tiley, H.; Drenovsky, R.E. Phylogenetic patterns of foliar mineral nutrient accumulation among gypsophiles and their relatives in the Chihuahuan Desert. *Am. J. Bot.* **2017**, *104*, 1442–1450. [CrossRef]
- 94. Kruckeberg, A.R. *California Serpentines: Flora, Vegetation, Geology, Soils, and Management Problems;* University of California Press: Berkeley, CA, USA, 1984.
- 95. Kazakou, E.; Adamidis, G.C.; Baker, A.J.; Reeves, R.D.; Godino, M.; Dimitrakopoulos, P.G. Species adaptation in serpentine soils in Lesbos Island (Greece): Metal hyperaccumulation and tolerance. *Plant Soil* **2010**, *332*, 369–385. [CrossRef]
- 96. Galey, M.L.; van der Ent, A.; Iqbal, M.C.M.; Rajakaruna, N. Ultramafic geoecology of south and Southeast Asia. *Bot. Stud.* 2017, 58, 18. [CrossRef]
- Prasad, R.; Shivay, Y.S. Sulphur in soil, plant and human nutrition. Proc. Natl. Acad. Sci. India Sect. B Biol. Sci. 2018, 88, 429–434.
 [CrossRef]
- Guo, W. Magnesium homeostasis mechanisms and magnesium use efficiency in plants. In *Plant Macronutrient Use Efficiency:* Molecular and Genomic Perspectives in Crop Plants; Hossain, M.A., Kamiya, T., Burritt, D., Tran, L.S.P., Fujiwara, T., Eds.; Academic Press: Cambridge, MA, USA, 2017; pp. 197–213. [CrossRef]
- Conn, S.J.; Conn, V.; Tyerman, S.D.; Kaiser, B.N.; Leigh, R.A.; Gilliham, M. Magnesium transporters, MGT2/MRS2-1 and MGT3/MRS2-5, are important for magnesium partitioning within *Arabidopsis thaliana* mesophyll vacuoles. *New Phytol.* 2011, 190, 583–594. [CrossRef]
- 100. Shaul, O. Magnesium transport and function in plants: The tip of the iceberg. Biometals 2002, 15, 307–321. [CrossRef]
- Tyndall, R.W.; Hull, J.C. Vegetation, flora, and plant physiological ecology of serpentine barrens of eastern North America. In Savannas, Barrens, and Rock Outcrop Plant Communities of North America; Anderson, R.C., Fralish, J.S., Baskin, J.M., Eds.; Cambridge University Press: Cambridge, UK, 1999; pp. 67–82. [CrossRef]
- 102. Boi, M.E.; Medas, D.; Aquilanti, G.; Bacchetta, G.; Birarda, G.; Cappai, G.; Carlomagno, I.; Casu, M.A.; Gianoncelli, A.; Meneghini, C.; et al. Mineralogy and Zn Chemical Speciation in a Soil-Plant System from a Metal-Extreme Environment: A Study on *Helichrysum microphyllum* subsp. *tyrrhenicum* (Campo Pisano Mine, SW Sardinia, Italy). *Minerals* 2020, 10, 259. [CrossRef]
- 103. Palacio, S.; Aitkenhead, M.; Escudero, A.; Montserrat-Martí, G.; Maestro, M.; Robertson, A.J. Gypsophile chemistry unveiled: Fourier transform infrared (FTIR) spectroscopy provides new insight into plant adaptations to gypsum soils. *PLoS ONE* 2014, 9, e107285. [CrossRef] [PubMed]
- 104. He, H.; Veneklaas, E.J.; Kuo, J.; Lambers, H. Physiological and ecological significance of biomineralization in plants. *Trends Plant Sci.* 2014, *19*, 166–174. [CrossRef]
- 105. Marschner, H. Marschner's Mineral Nutrition of Higher Plants, 3rd ed.; Academic Press: Cambridge, MA, USA, 2012.
- 106. Visscher, A.M.; Paul, A.L.; Kirst, M.; Guy, C.L.; Schuerger, A.C.; Ferl, R.J. Growth performance and root transcriptome remodeling of *Arabidopsis* in response to Mars–like levels of magnesium sulfate. *PLoS ONE* 2010, *5*, e12348. [CrossRef] [PubMed]
- 107. Oze, C.; Skinner, C.; Schroth, A.W.; Coleman, R.G. Growing up green on serpentine soils: Biogeochemistry of serpentine vegetation in the Central Coast Range of California. *Appl. Geochem.* **2008**, *23*, 3391–3403. [CrossRef]
- Brady, K.U.; Kruckeberg, A.R.; Bradshaw, H.D., Jr. Evolutionary ecology of plant adaptation to serpentine soils. *Annu. Rev. Ecol. Evol. Syst.* 2005, 36, 243–266. [CrossRef]
- 109. Mooney, H.A. Influence of soil type on the distribution of two closely related species of Erigeron. *Ecology* **1966**, 47, 950–958. [CrossRef]
- 110. Burghardt, M.; Burghardt, A.; Gall, J.; Rosenberger, C.; Riederer, M. Ecophysiological adaptations of water relations of *Teucrium chamaedrys* L. to the hot and dry climate of xeric limestone sites in Franconia (Southern Germany). *Flora* 2008, 203, 3–13. [CrossRef]
- 111. Mota, J.F.; Sánchez-Gómez, P.; Guirado Romero, J.S. *Diversidad Vegetal de las Yeseras Ibéricas: El Reto de los Archipiélagos Edáficos Para la Biología de la Conservación;* ADIF–Mediterráneo Asesores Consultores: Almería, Spain, 2011.
- 112. Martínez-Hernández, F.; Mendoza-Fernández, A.J.; Pérez-García, F.J.; Martínez-Nieto, M.I.; Garrido-Becerra, J.A.; Salmerón-Sánchez, E.; Merlo, M.E.; Gil, C.; Mota, J.F. Areas of endemism as a conservation criterion for Iberian gypsophilous flora: A multi–scale test using the NDM/VNDM program. *Plant Biosyst.* 2015, 149, 483–493. [CrossRef]
- Van Gils, H.A.M.J.; Conti, F.; Ciaschetti, G.; Westinga, E. Fine resolution distribution modelling of endemics in Majella National Park, Central Italy. *Plant Biosyst.* 2012, 146, 276–287. [CrossRef]

- 114. Tomaselli, M.; Foggi, B.; Carbognani, M.; Gennai, M.; Petraglia, A. The rock-face vegetation in the northern Apennines and neighbouring mountain areas, from the coast line to the highest summits. *Phytocoenologia* **2019**, *49*, 7–70. [CrossRef]
- 115. DeChaine, E.G.; Martin, A.P. Marked genetic divergence among sky island populations of *Sedum lanceolatum* (Crassulaceae) in the Rocky Mountains. *Am. J. Bot.* 2005, *92*, 477–486. [CrossRef]
- 116. Boucher, F.C.; Zimmermann, N.E.; Conti, E. Allopatric speciation with little niche divergence is common among alpine Primulaceae. J. Biogeogr. 2016, 43, 591–602. [CrossRef]
- 117. Cole, C.T. Genetic variation in rare and common plants. Annu. Rev. Ecol. Evol. Syst. 2003, 34, 213–237. [CrossRef]
- 118. Wang, I.J.; Bradburd, G.S. Isolation by environment. Mol. Ecol. 2014, 23, 5649–5662. [CrossRef] [PubMed]
- 119. Clarke, G.M.; O'Dwyer, C. Genetic variability and population structure of the endangered golden sun moth, *Synemon plana. Biol. Conserv.* **2000**, *92*, 371–381. [CrossRef]
- 120. O'Dell, R.E.; Rajakaruna, N. Intraspecific variation, adaptation, and evolution. In *Serpentine: Evolution and Ecology in a Model System*; Harrison, S.P., Rajakaruna, N., Eds.; University of California Press: Berkeley, CA, USA, 2011; pp. 97–137.
- 121. Melendo, M.; Giménez, E.; Cano, E.; Gómez-Mercado, F.; Valle, F. The endemic flora in the south of the Iberian Peninsula: Taxonomic composition, Biological spectrum, pollination, reproductive mode and dispersal. *Flora* **2003**, *198*, 260–276. [CrossRef]
- 122. Turchetto, C.; Segatto, A.L.A.; Mäder, G.; Rodrigues, D.M.; Bonatto, S.L.; Freitas, L.B. High levels of genetic diversity and population structure in an endemic and rare species: Implications for conservation. *AoB Plants* **2016**, *8*, plw002. [CrossRef]
- 123. Lutz, E.; Schneller, J.J.; Holderegger, R. Understanding population history for conservation purposes: Population genetics of *Saxifraga aizoides* (Saxifragaceae) in the lowlands and lower mountains north of the Alps. *Am. J. Bot.* 2000, *87*, 583–590. [CrossRef]
- Cánovas, J.L.; Jiménez, J.F.; Mota, J.F.; Sánchez-Gómez, P. Genetic diversity of *Viola cazorlensis* Gand. an endemic species of Mediterranean dolomitic habitats: Implications for conservation. *System. Biodivers.* 2015, 13, 571–580. [CrossRef]
- 125. Martín-Hernanz, S.; Martínez-Sánchez, S.; Albaladejo, R.G.; Lorite, J.; Arroyo, J.; Aparicio, A. Genetic diversity and differentiation in narrow versus widespread taxa of *Helianthemum* (Cistaceae) in a hotspot: The role of geographic range, habitat, and reproductive traits. *Ecol. Evol.* **2019**, *9*, 3016–3029. [CrossRef] [PubMed]
- 126. Chiang, Y.C.; Hung, K.H.; Schaal, B.A.; Ge, X.J.; Hsu, T.W.; Chaing, T.Y. Contrasting phylogeographical patterns between mainland and island taxa of the *Pinus luchuensis* complex. *Mol. Ecol.* **2006**, *15*, 765–779. [CrossRef] [PubMed]
- 127. Salmerón-Sánchez, E.; Merlo, M.E.; Medina-Cazorla, J.M.; Pérez-García, F.J.; Martínez-Hernández, F.; Garrido-Becerra, J.A.; Mendoza-Fernández, A.J.; Valle, F.; Mota, J.F. Variability, genetic structure and phylogeography of the dolomitophilous species *Convolvulus boissieri* (Convolvulaceae) in the Baetic ranges, inferred from AFLPs, plastid DNA and ITS sequences. *Bot. J. Linn. Soc.* 2014, 176, 505–523. [CrossRef]
- 128. Schönswetter, P.; Stehlik, I.; Holderegger, R.; Tribsch, A. Molecular evidence for glacial refugia of mountain plants in the European Alps. *Mol. Ecol.* 2005, 14, 3547–3555. [CrossRef] [PubMed]
- 129. Neel, M.C.; Ellstrand, N.C. Patterns of allozyme diversity in the threatened plant *Erigeron parishii* (Asteraceae). *Am. J. Bot.* 2001, *88*, 810–818. [CrossRef]
- 130. Neel, M.C.; Ellstrand, N.C. Conservation of genetic diversity in the endangered plant *Eriogonum ovalifolium* var. *vineum* (Polygonaceae). *Conserv. Genet.* **2003**, *4*, 337–352. [CrossRef]
- 131. Neel, M.C. Patch connectivity and genetic diversity conservation in the federally endangered and narrowly endemic plant species *Astragalus albens* (Fabaceae). *Biol. Conserv.* **2008**, *141*, 938–955. [CrossRef]